NOTICE!!

These documents have been scanned! Do not place un-scanned documents beneath this notice! Do not remove this notice from this file!

> GPO Jacket No. 560-102 Print Order 61540 Rise Business Services, LLC Job=AZ15 5/17/2019



Box Number = AZ15062



Claim Begin-End: AMC404905-AMC404906

1 Initial Receipt



United States Department of the Interior Bureau of Land Management

Receipt

LANDS/RECREATION & PLANNING ONE N CENTRAL AVE PHOENIX, AZ 85004 -2203 Phone:

No:

2277361

Transaction #: 2349275

Date of Transaction: 01/13/2011

ENTERED INTO COMPUTER

CUSTOMER:

FEB 16 2011 PB

KEVIN MOSSER 820 MONDELL ST

THERMOPOLIS,WY 82443-2326 US

LINE #	QTY	DESCRIPTION	REMARKS	UNIT PRICE	TOTAL
1	2.00	LOCATABLE MINERALS / MINING CLAIMS- NEW,UNADJUD, ONE OR MORE AUTH NOS / NEW MINING CLAIM PROCESSING FEE \$15 CASES: AMC404905/\$15.00, AMC404906/\$15.00		- n/a -	30.00
2	2.00	LOCATABLE MINERALS / MINING CLAIMS- NEW,UNADJUD, ONE OR MORE AUTH NOS / NEW MINING CLAIM LOCATION FEE \$34 CASES: AMC404905/\$34.00, AMC404906/\$34.00		- n/a -	68.00
3	2.00	LOCATABLE MINERALS / MINING CLAIMS- NEW,UNADJUD, ONE OR MORE AUTH NOS / NEW MINING CLAIM MAINT FEE \$140 CASES: AMC404905/\$140.00, AMC404906/\$140.00		- n/a -	280.00
			ТОТА	L:	\$378.00

		PAYMENT INFORMATION		
1	AMOUNT:	378.00	POSTMARKED:	01/08/2011
	TYPE:	CHECK	RECEIVED:	01/12/2011
	CHECK NO:	1717		
		MOSSER, KEVIN 820 MONDELL ST THERMOPOLIS WY 82443-2326 US		

REMARKS		

This receipt was generated by the automated BLM Collections and Billing System and is a paper representation of a portion of the official electronic record contained therein.

NOTICE!!

These documents have been scanned!

Do not place un-scanned documents beneath this notice!

Do not remove this notice from this file!

GPO Jacket No. 560-102 Print Order 61540 Rise Business Services, LLC Job=AZ15 5/17/2019



Box Number= AZ15062



Claim Begin-End: AMC404905-AMC404906

2 Correspondence



NO DOCUMENTS FOUND

NO DOCUMENTS FOUND NO DOCUMENTS FOUND

NOTICE!!

These documents have been scanned!

Do not place un-scanned documents beneath this notice!

Do not remove this notice from this file!

GPO Jacket No. 560-102 Print Order 61540 Rise Business Services, LLC Job=AZ15 5/17/2019



Box Number= AZ15062



Claim Begin-End: AMC404905-AMC404906

3 Transfers



NO DOCUMENTS FOUND

NO DOCUMENTS FOUND NO DOCUMENTS FOUND

NOTICE!!

These documents have been scanned!

Do not place un-scanned documents beneath this notice!

Do not remove this notice from this file!

GPO Jacket No. 560-102 Print Order 61540 Rise Business Services, LLC Job=AZ15 5/17/2019



Box Number= AZ15062



Claim Begin-End: AMC404905-AMC404906

4 Miscellaneous



NO DOCUMENTS FOUND

NO DOCUMENTS FOUND NO DOCUMENTS FOUND

NOTICE!!

These documents have been scanned!

Do not place un-scanned documents beneath this notice!

Do not remove this notice from this file!

GPO Jacket No. 560-102
Print Order 61540
Rise Business Services, LLC
Job=AZ15 5/17/2019



Box Number= AZ15062



Claim Begin-End: AMC404905-AMC404906

5 Annual Filings



Form 3830-2 (January 2017)

Nueva Alaska
 New Desert

3. New Glory #1

4. New Glory #2

5. RV - #1

6. RV - #2

UNITED STATES DEPARTMENT OF THE INTERIOR BUREAU OF LAND MANAGEMENT

MAINTENANCE FEE WAIVER CERTIFICATION

FORM APPROVED OMB NO. 1004-0114 Expires: January 31, 2020

BLM RECORDATION SERIAL NUMBER

AMC 386105

AMC 386106

AMC 386107

AMC 386108

AMC 404905

AMC 404906

SEE INSTRUCTIONS ON PAGE 2

This small miner waiver is filed for the assessment year beginning on September 1, 2019 and ending on September 1, 2020

- The undersigned and all related parties owned ten or fewer mining claims, mill, or tunnel sites located and maintained on Federal lands in the United States of America on September 1, 2019.
- The undersigned have performed the assessment work required by law for each mining claim listed prior to filing this waiver and understand that by filing this form, the undersigned must file an affidavit of assessment work with the Bureau of Land Management (BLM) by the December 30th following the filing of this waiver.
- 4. The undersigned understand that if the assessment work obligation has not yet come due under 30 U.S.C. 28 (for those claims in their first assessment year only), a notice of intent to hold reciting this condition must be recorded by the December 30th following the filing of this waiver.
- 5. The undersigned understand that mill and tunnel sites may also be listed on this waiver and be waived from payment of the maintenance fee, and that a notice of intent to hold for these sites is required to be filed with the BLM by the December 30th following the filing of this waiver.
- 6. The undersigned understand and acknowledge that pursuant to 43 U.S.C. 1212 and 18 U.S.C. 1001, the filing or recording of a false, fictitious, or fraudulent document with the BLM may result in a fine of up to \$250,000, a prison term not to exceed five years, or both.
- 7. The mining claims, mill or tunnel sites for which this waiver from payment of the maintenance fees is requested are:

CLAIM OR SITE NAME

	> w E
	TO THE
	2: 3 2: 3
	> 2 0
non Ma	m 8/24/19
(Owi	ner's Signature)
Thermopolis	WY 82443
(City)	(State) (Zip Coo
- (Own	ner's Signature)
(City)	(State) (Zip Coo
- (Owi	ner's Signature)
(City)	(State) (Zip Coo
(Own	ner's Signature)
(City)	(State) (Zip Coo
it)	11-1-2772
	(City) (Own (City) (Own (City) (Own (City)

386105

BLM RECORDATION SERIAL NUMBER

Form 3830-2 (January 2017)

1. Nueva Alaska

2. New Desert

UNITED STATES DEPARTMENT OF THE INTERIOR BUREAU OF LAND MANAGEMENT

MAINTENANCE FEE WAIVER CERTIFICATION



AMC386105

AMC386106

FORM APPROVED OMB NO. 1004-0114 Expires: January 31, 2020

SEE INSTRUCTIONS ON PAGE 2

- . This small miner waiver is filed for the assessment year beginning on September 1, 2018 and ending on September 1, 2019
- The undersigned and all related parties owned ten or fewer mining claims, mill, or tunnel sites located and maintained on Federal lands in the United States of America on September 1, 2018.
- The undersigned have performed the assessment work required by law for each mining claim listed prior to filing this waiver and understand that by filing this form, the undersigned must file an affidavit of assessment work with the Bureau of Land Management (BLM) by the December 30th following the filing of this waiver.
- 4. The undersigned understand that if the assessment work obligation has not yet come due under 30 U.S.C. 28 (for those claims in their first assessment year only), a notice of intent to hold reciting this condition must be recorded by the December 30th following the filing of this waiver.
- 5. The undersigned understand that mill and tunnel sites may also be listed on this waiver and be waived from payment of the maintenance fee, and that a notice of intent to hold for these sites is required to be filed with the BLM by the December 30th following the filing of this waiver.
- 6. The undersigned understand and acknowledge that pursuant to 43 U.S.C. 1212 and 18 U.S.C. 1001, the filing or recording of a false, fictitious, or fraudulent document with the BLM may result in a fine of up to \$250,000, a prison term not to exceed five years, or both.
- 7. The mining claims, mill or tunnel sites for which this waiver from payment of the maintenance fees is requested are:

CLAIM OR SITE NAME

3. New Glory #1	AMC386107	7 2	
4. New Glory #2	AMC386108		> 1
5. RV - 1	AMC404905	NEW SP	NEC
6. RV - 2	AMC404906	X	sim .
7.		Z D	mm
8.		70 =	20
9.		3 0	<u> </u>
10.			1 9
The owner(s) (claimants) of the above mining claims and sites are:		· · · · · · · · · · · · · · · · · · ·	
K		1	,
Kevin L. Mosser	Min Moss	~ 8/2	9/18
(Owner's Name - Please Print)	(Owner's S	Signature)	
1028 Amoretti Street	hermopolis	WY	82443
(Owner's Mailing Address)	(City)	(State)	(Zip Code)
(Owner's Name - Please Print)	(Owner's S	Signature)	
(Owner's Mailing Address)	(City)	(State)	(Zip Code)
	AZ	483	
(Owner's Name - Please Print)	ENTERED	4(83 HiSEP) 1 4 201	8
(Owner's Mailing Address)	(City)	(State)	(Zip Code)
(Owner's Name - Please Print)	(Owner's S	Signature)	



4257954

(Owner's Name - Please Print)	(Own	ner's Signature)	
(Owner's Mailing Address)	(City)	(State)	(Zip Code)
(Owner's Name - Please Print)	(Own	ner's Signature)	
(Owner's Mailing Address)	(City)	(State)	(Zip Code)
(Owner's Name - Please Print)	(Owi	ner's Signature)	
(Owner's Mailing Address)	(City)	(State)	(Zip Code)
(Owner's Name - Please Print)	(Owi	ner's Signature)	
(Owner's Mailing Address)	(City)	(State)	(Zip Code)

18 U.S.C. 1001 and 43 U.S.C. 1212 make it a crime for any person knowingly and willfully to make to any department or agency of the United States any false, fictitious or fraudulent statements or representations as to any matter within its jurisdiction.

INSTRUCTIONS

- 1. This certification is made under the provisions of 43 U.S.C. § 1744 and 30 U.S.C. §28-28k and the regulations thereunder (43 CFR Part 3830).
- 2. The claimant(s) must fill in the dates in paragraph 1 for the beginning and ending of the assessment year for which this waiver is sought.
- 3. The claimant(s) must fill in the date in paragraph 2 for the beginning of the assessment year for which this waiver is sought.
- 4. All claim and site names and BLM serial numbers must be listed for the mining claims, mill sites, and tunnel sites for which the waiver is sought.
- 5. All owners of the mining claims, mill sites, and tunnel sites and their addresses must be given.
- 6. This waiver form must be signed by all the claimants or their designated agent, in original form. If an agent is designated, a notarized designation of agent, signed by all of the claimants with proper address given, must be submitted with this waiver.
- 7. This form must be filed no later than September 1st for the upcoming assessment year in the BLM State Office where the mining claims or sites are recorded, or the waiver cannot be granted by the BLM. (Example: To obtain a waiver for the assessment year 2012, which begins on September 1, 2011, you must qualify for and file for a waiver no later than September 1, 2011, in the proper BLM State Office.)
- 8. For all mining claims which require assessment work, you must record an affidavit of labor on or before the December 30th immediately following the filing of this waiver. For all other mining claims or sites waived, you must record a notice of intent to hold on or before the December 30th immediately following the filing of this waiver.
- 9. Mill and tunnel sites may also be listed on this waiver and be waived from payment of the maintenance fee. A notice of intent to hold for these sites is required to be filed by the December 30th following the filing of this waiver.

STATE OF ARIZONA

404905

AFFIDAVIT OF ANNUAL ASSESSMENT WORK FOR MAINTENANCE OF MINING CLAIM(S) AND SITE(S)

TO ALL WHOM IT MAY CONCERN:

The undersigned, <u>Kevin L. Mosser</u>, certifies that at least **ONE HUNDRED DOLLARS {\$100.00}** of labor and expense was performed per claim as the required annual assessment work for the assessment year beginning / ending on <u>September 1st, 2018</u>, for the mining claims listed below.

BLM Serial Number(s):
AMC 386105
AMC 386106
AMC 386107 ~
AMC 389108
AMC 404905 L
AMC 40 06 > S
for the purposes of holding and urther develop the mineral potential of
Mosser Minning & Minerals 1028 Amoretti Street Thermopolis, WY 82443 (307) 864-4090
By: Morn Morn (Owner, Claimant, Agent)

Subscribed, sworn to, and acknowledged before me,
This 29th day of August 2018 by Kevin L. Mosser.

(Notary Publication of August 2018)

Karen Slocum, Notary Public (Notary Public)

4257954



U.S. Department of the Interior Bureau of Land Management Arizona State Office One North Central Avenue; Ste. 800 Phoenix, AZ 85004-4427

Dear BLM Representative:

Please Find enclosed a copy of my Maintenance Fee Waiver Certification, a copy of my Affidavit of Assessment Work for the 2018 fiscal year, stating that I have completed the required Assessment Work for my 6-claims in Arizona, and a payment of \$60.00 to cover the filing costs.

Please append the enclosed document to the necessary files, and if possible send a "physical" receipt for the filing to the address below.

Thank You,

Kwi Mom

Kevin L. Mosser 1028 Amoretti Street Thermopolis, WY

82443





U.S. POSTAGE PAID PME 2-Day THERMOPOLIS, WY 82443 AUG 29, 18 AMOUNT

\$24.70 R2304W121576-05

PRIORITY * MAIL * **EXPRESS™**

BLM AZ STATE OFFICE

MIS SEP - 4 A HISTORY

PHOENIX. ARIZONA

WHEN USED INTERNATIONALLY, A CUSTOMS DECLARATION LABEL MAY BE REQUIRED.



EP13F July 2013 OD: 12.5 x 9.5



PS10001000006

	E L 9	36134	2 2 O C	2		
					_	

RNATIONAL USE



PRIORITY * MAIL * EXPRESS™

PAYMENT BY ACCOUNT (if applicable)	ORIGIN (POSTAL SERVI	CE USE ONLY)		19 14 14 14 14 14 14 14 14 14 14 14 14 14
그걸 마음이는 생기를 사용하여 병원들에 가장 동네가 가지?	1-Day	2-Day	Military	□ DPO
DELIVERY OPTIONS (Customer Use Only)	PO ZIP Code	Schoduled Delivery Date (MM/DD/YY)	Postage	
SIGNATURE REQUIRED Note: The maller must check the "Signature Required" box if the mailer: Requires the addressee's signature; OR 2) Purchases additional insurance; OR 3) Purchases COD service; OR 4)		\$ 2.00	72
Purchases Return Receipt service. If the box is not checked, the Postal Service will leave the item in the addressee mail receptacle or other secure location without attempting to obtain the addressee's signature on delivery.	Date Accepted (MM/DD/YY)	Scheduled Delivery Time	Insurance Fee	GOO Fen
Delivery Options	14)443	☐ 10:30 AM ☐ 3:00 PM ☐ 12 NOON	\$	\$
Grand AM Delivery Required (additional fee, where available*) "Refer to USPS.com* or local Post Office" for availability.	Time Accupted	10:30 AM Delivery Fee	Fleturn Hasaipt Foo	Live Animal fransportation Fee
TO: (PLEASE PRINT) PHONE ()	7 3 17 PM	\$	\$	\$
	Special Handling/Fragile	Sunday/Holklay Premium Fee	Total Postage & Fee	5
A to sugar a series of		1]	
Bath - Arrand Sond Differe	\$	\$		
	Weight Elet Flat Flat	Acceptance Employee Initials		$I_{\mathcal{F}_{2}}$
ONE MOVIE SENERAL AVE BOUT MOS	1	1 字 グー		1.
Ø	lbs. ⟨`;'< 025.		\$	
ZIP + 4° (U.S. ADDŘESSES ONLÝ)		TVICE USE ONLY)		できた機能の表現を作べる
the second of the second of	Delivery Attempt (MM/DD/YY)	Time Employee	Signature	
<u> </u>		□ PM		
For pickup or USPS Tracking**, visit USPS.com or call 800-222-1811.	Delivery Attempt (MM/DD/YY)	Time Employee	Signature	
■ \$100.00 insurance included.	1	- AM		

757

VISIT US AT USPS.COM® ORDER FREE SUPPLIES ONLINE

WRITE FIRMLY WITH BALL POINT PEN ON HARD SURFACE TO MAKE ALL COPIES LEGIBLE.





□ PM PSN 7690-02-000-999



3-ADDRESSEE COPY

United States Department of the Interior Bureau of Land Management

Receipt

DIV OF LANDS, MINRLS & ENERGY ONE N CENTRAL AVE PHOENIX, AZ 85004 -4427 Phone: 602-417-9200

No:

4257954

Transaction #: 4373524
Date of Transaction: 09/07/2018

CUSTOMER:


KEVIN MOSSER
1028 AMORETTI ST
THERMOPOLIS, WY 82443-3016 US

LINE #	QTY	DESCRIPTION	REMARKS	UNIT PRICE	TOTAL
1	1.00	LOCATABLE MINERALS / MINING CLAIMS- NOT NEW-UNADJUD,ONE AUTH NO. ONLY / MINING CLAIM MONEY RECEIVED CASES: AMC386105/\$60.00	POL 2018/6 WAV	- n/a -	60.00
	-		TOTA	AL:	\$60.00

		PAYMENT INFORMATION		
1	AMOUNT:	60.00	POSTMARKED: N/A	
	TYPE:	CHECK	RECEIVED: 09/07/2018	
	CHECK NO:	: 2320		
	II I	MOSSER, KEVIN 820 MONDELL ST THERMOPOLIS WY 82443-3016 US		

REMARKS	

This receipt was generated by the automated BLM Collections and Billing System and is a paper representation of a portion of the official electronic record contained therein.





BUREAU OF LAND MANAGEMENT DEPARTMENT OF THE INTERIOR **UNITED STATES**

(January 2017) Form 3830-2

MAINTENANCE FEE WAIVER CERTIFICATION

(Owner's Mailing Address)

(Owner's Name - Please Print)

(Owner's Mailing Address)

(Owner's Name - Please Print)

(Owner's Mailing Address),

(Owner's Name - Please Print)

OMB NO. 1004-0114 FORM APPROVED

(Sip Code) (Owner's Mailing Address) 82443 Thermopolis WY 1028 Amoretti Street (Owner's Signature) (Owner's Name - Please Print) Kevin L. Mosser / Mosser Mining & Minerals, L.L.C. The owner(s) (claimants) of the above mining claims and sites are: N N 0 .01 ENX. 6 .8 · L 906t0t DWY 6. RV-#2 **SMC 404905** 5. RV-#1 80198E DMA 4. New Glory #2 **AMC 386107** 3. New Glory#1 **901986 DMA** 2. New Desert AMC 386105 I. Nueva Alaska BLM RECORDATION SERIAL NUMBER CLAIM OR SITE NAME 7. The mining claims, mill or tunnel sites for which this waiver from payment of the maintenance fees is requested are: document with the BLM may result in a fine of up to \$250,000, a prison term not to exceed five years, or both. 6. The undersigned understand and acknowledge that pursuant to 43 U.S.C. 1212 and 18 U.S.C. 1001, the filing or recording of a false, fictitious, or fraudulent intent to hold for these sites is required to be filed with the BLM by the December 30th following the filing of this waiver. 5. The undersigned understand that mill and tunnel sites may also be listed on this waiver and be waived from payment of the maintenance fee, and that a notice of a notice of intent to hold reciting this condition must be recorded by the December 30th following the filing of this waiver. 4. The undersigned understand that if the assessment work obligation has not yet come due under 30 U.S.C. 28 (for those claims in their first assessment year only), the undersigned must file an affidavit of assessment work with the Bureau of Land Management (BLM) by the December 30th following the filing of this waiver. 3. The undersigned have performed the assessment work required by law for each mining claim listed prior to filing this waiver and understand that by filing this form, of America on September I, 2017 2. The undersigned and all related parties owned ten or fewer mining claims, mill, or tunnel sites located and maintained on Federal lands in the United States This small miner waiver is filed for the assessment year beginning on September 1, 2017 and ending on September 1, 2018 SEE INSTRUCTIONS ON PAGE 2 Expires: January 31, 2020

(Sip Code) (State) (City)

(City)

(City)

(Owner's Signature)

(Owner's Signature)

(Owner's Signature)

(State)

(Sip Code)

(SboD qiS)

(Owner's Name - Please Print)	(Own	ner's Signature)	
(Owner's Mailing Address)	(City)	(State)	(Zip Code
(Owner's Name - Please Print)	(Own	ner's Signature)	
(Owner's Mailing Address)	(City)	(State)	(Zip Code

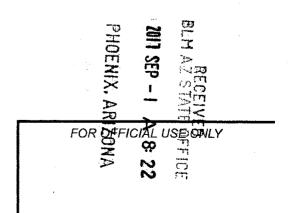
(Owner's Name - Please Print)	(Own	ner's Signature)	
(Owner's Mailing Address)	(City)	(State)	(Zip Code
(Owner's Name - Please Print)	(Owi	ner's Signature)	
(Owner's Mailing Address)	(City)	(State)	(Zip Code

INSTRUCTIONS


- 1. This certification is made under the provisions of 43 U.S.C. § 1744 and 30 U.S.C. §28-28k and the regulations thereunder (43 CFR Part 3830).
- 2. The claimant(s) must fill in the dates in paragraph 1 for the beginning and ending of the assessment year for which this waiver is sought.
- 3. The claimant(s) must fill in the date in paragraph 2 for the beginning of the assessment year for which this waiver is sought.
- 4. All claim and site names and BLM serial numbers must be listed for the mining claims, mill sites, and tunnel sites for which the waiver is sought.
- 5. All owners of the mining claims, mill sites, and tunnel sites and their addresses must be given.

false, fictitious or fraudulent statements or representations as to any matter within its jurisdiction.

- 6. This waiver form must be signed by all the claimants or their designated agent, in original form. If an agent is designated, a notarized designation of agent, signed by all of the claimants with proper address given, must be submitted with this waiver.
- 7. This form must be filed no later than September 1st for the upcoming assessment year in the BLM State Office where the mining claims or sites are recorded, or the waiver cannot be granted by the BLM. (Example: To obtain a waiver for the assessment year 2012, which begins on September 1, 2011, you must qualify for and file for a waiver no later than September 1, 2011, in the proper BLM State Office.)
- 8. For all mining claims which require assessment work, you must record an affidavit of labor on or before the December 30th immediately following the filing of this waiver. For all other mining claims or sites waived, you must record a notice of intent to hold on or before the December 30th immediately following the filing of this waiver.
- 9. Mill and tunnel sites may also be listed on this waiver and be waived from payment of the maintenance fee. A notice of intent to hold for these sites is required to be filed by the December 30th following the filing of this waiver.



STATE OF ARIZONA



AFFIDAVIT OF ANNUAL ASSESSMENT WORK FOR MAINTENANCE OF MINING CLAIM(S) AND SITE(S)

TO ALL WHOM IT MAY CONCERN:

The undersigned, <u>Kevin L. Mosser</u>, certifies that at least **ONE HUNDRED DOLLARS {\$100.00}** of labor and expense was performed per claim as the required annual assessment work for the assessment year beginning / ending on <u>September 1st, 2017</u>, for the mining claims listed below.

Name(s) of Claim(s) or Site(s):	BLM Serial Number(s):
Nueva Alaska	AMC 386105
New Desert	AMC 386106
New Glory #1	AMC 386107
New Glory #2	AMC 386108
RV-#1	AMC 404905
RV-#2	AMC 404906
The afore mentioned assessment work was made for the maintaining said claims in good standing, and to further these claims in the future. Name and mailing address of the owner or claimant:	Kevin L. Mosser Mosser Minning & Merals 1028 Amoretti Street Thermopolis, WY 82443 (307) 864-4090
Dated this 29th day of August, 2017. By	(Owner, Claimant, Agent)
Subscribed, sworn to, and acknowledged before me, This 29 day of Aug., 2017 by Kevin L. I	Mosser. County of Hot springs State of Wiching Public State of Wiching Otary Public) SEP 14 2017 BY: FAM-

U.S. Department of the Interior Bureau of Land Management Arizona State Office One North Central Avenue, Ste. 800 Phoenix, AZ 85004-4427 BLM AZ STATE OFFICE

2011 SEP - 1 A 8: 21

PHOENIX. ARIZONA

Dear BLM Representative:

August 29th, 2017

Please Find enclosed a copy of my <u>Maintenance Fee Waiver Certification</u>, a copy of my <u>Affidavit of Assessment Work</u> for the 2017 fiscal year, stating that I have completed the required Assessment Work for my 6-claims in Arizona, and <u>a payment of \$60.00</u> to cover the filing costs.

Please append the enclosed document to the necessary files, and if possible send a "physical" receipt for the filing to the address below.

Thank You,

Kevin L. Mosser 1028 Amoretti Street Thermopolis, WY 82443



U.S. POSTAGE PAID THERMOPOLIS, WY 82443 AUG 29 17 AMOUNT

\$23.75 R2304W121576-04

PRIORITY * MAIL * **EXPRESS™**

OUR FASTEST SERVICE IN THE U.S.

WRITE FIRMLY WITH BALL POINT PEN ON HARD SURFACE TO MAKE ALL COPIES LEGIBLE. FROM: (PLEASE PRINT) Amored1 PAYMENT BY ACCOUNT (if applicable)

DELIVERY OPTIONS (Customer Use Only)

☐ No Saturday Delivery (delivered next business day) ☐ Sunday/Holiday Delivery Required (additional fee, where available*)

10:30 AM Delivery Required (additional fee, where available*)
Refer to USPS.com or local Post Office* for availability.

■ For pickup or USPS Tracking™, visit USPS.com or call 800-222-1811.

ATIONAL USE

UNITED STATES **POSTAL SERVICE ®** PRIORITY * MAIL * **EXPRESS™** This packaging is the property of the U.S. Postal Service® and is provided solely for use in sending Priority Mail Express™shipments. Misuse may have a violation of Endown I am This machanical is not for provide EDITE® II a Dactal Confider Info 2017. All rights reserved.

WHEN USED INTERNATIONALLY. A CUSTOMS DECLARATION LABEL MAY BE REQUIRED.

EP13F July 2013 OD: 12.5 x 9.5

PS10001000006

DPO □ SIGNATURE REQUIRED Note: The mailer must check the "Signature Required" box if the mailer: 1) □ 1-Day Requires the addressee's signature; 0.12 p quichases additional insurance; 0.13 p quichases COD service; 0.14 p quichases Home Recognition (i.e., this box is not checked, the Postal Service will leave the limit the addressee's mail receptacle or other secure location without attempting to obtain the addressee's signature on delivery. Delivery Options 2-Day 1-Day Military Scheduled Delivery Date Postage (MM/DD/YY) COD Fee Date Accepted (MM/DD/YY) Scheduled Delivery Time Insurance Fee ☐ 10:30 AM ☐ 3:00 PM [] 12 NOON 10:30 AM Delivery Fee Return Receipt Fee Live Animal D'PM ☐ Flat Rate Acceptance Employee Initiate DELIVERY (POSTAL SERVICE USE ONLY nivery Attempt (MW/DD/YY) Time FLAM ПРМ sivery Attempt (MM/DD/YY) Time Employee Signature □ AM ПРМ LABEL 11-B, SEPTEMBER 2015 PSN 7690-02-000-99 3-ADDRESSEE COPY

VISIT US AT USPS.COM ORDER FREE SUPPLIES ONLINE

TO: (PLEASE PRINT)







PRIORITY * MAIL * EXPRES



GUARANTEED*

* * *

TRACKED

* * *

INSURED

*

FLAT RATE ENVELOPE

ONE RATE ★ ANY WEIGHT*

PS10001000006

EP13F July 2013 OD: 12.5 x 9.5 PHOENIX, ARIZONA

12:8 A 1- 932 FINE:

BEW AZ STATE OFFICE



^{*} Money Back Guarantee to U.S., select APO/FPO/DPO, and select International destinations. See DMM and IMM at pe,usps,com for complete details.

^{*} For International shipments, the maximum weight is 4 lbs.

United States Department of the Interior Bureau of Land Management

Receipt

DIV OF LANDS, MINRLS & ENERGY ONE N CENTRAL AVE PHOENIX, AZ 85004 -4427 Phone: 602-417-9200

No:

3971262

Transaction #: 4081191
Date of Transaction: 09/05/2017

CUSTOMER:

KEVIN MOSSER
1028 AMORETTI ST
THERMOPOLIS, WY 82443-3016 US

LINE #	QTY	DESCRIPTION	REMARKS	UNIT PRICE	TOTAL
1	1.00	LOCATABLE MINERALS / MINING CLAIMS- NOT NEW-UNADJUD,ONE AUTH NO. ONLY / MINING CLAIM MONEY RECEIVED CASES: AMC386105/\$60.00	POL 2017/6 WAV	- n/a -	60.00
			TOTA	AL:	\$60.00

PAYMENT INFORMATION					
1	AMOUNT:	60.00	POSTMARKED:	08/29/2017	
	TYPE:	CHECK	RECEIVED:	09/01/2017	
	CHECK NO:	2446			
	NAME: MOSER, KEVIN 1028 AMORETTI ST THERMOPOLIS WY 82443-3016 US				

 <u> </u>	
REMARKS	
 REWARKS	

This receipt was generated by the automated BLM Collections and Billing System and is a paper representation of a portion of the official electronic record contained therein.

U.S. Department of the Interior Bureau of Land Management Arizona State Office One North Central Avenue Phoenix, AZ 85004

Dear BLM Representative:

December 22nd, 2016

Please Find enclosed a copy of my Notice Of Intent to Hold for the 2017 fiscal year, and a payment of \$60 (6 x \$10/claim). I will complete the required Assessment Work for my 6-claims held in Arizona.

Please append the enclosed document to the necessary files, and if possible send a "physical" receipt for the filing to the address below.

Thank You,

Kevin L. Mosser 1028 Amoretti Street Thermopolis, WY

82443

		ON TO HOLD MINING CLAI	MS/SITES				
Kevin L Mosser			BLM	_	0 3	PLM	
1028 Amoretti Street		_	Date	7		*** ·**	
Thermopolis, WY 82443			Stamp	ŗ	DIN DEC	三名	
					:	, 28 HX.	E E
	eck here if this ne:(307) 93	is a change of address. 21-2877	-			ARIZ ARIZ	RECEIVED
E-mail A	E-mail Address: kevmosser@aol.com						
file a No Reason Mai Mill Cla BLI def	tice of Intent to for filing a Not intenance fee or tunnel sites im(s) was loca M has deferred erment includio	ne claims(s) and/or site(s) lists that the county where the county was paid to maintain claim(s). It is assessment work (attach county date petition was filed.) wer / Exemption filed 8/26/16	he claim (s) is located of an assessment wo s) during this assessment year.	rk filing (d nent year.	r 20 <u>17</u> , ar check one):	nd I (We) ha	ive filed or will
Line No.	AMC NUMBER	CLAIM/SITE NAME	COUNTY RECOR		TWP	RNG	SEC
1	AMC386105	Nueva Alaska			0050N	0100W	033
2	AMC386106	New Desert			0050N	0140W	021
3	AMC386107	New Glory #1			0050N	0140W	004
4	AMC386108	New Glory #2			0050N	0140W	005
5	AMC404905	RV - 1			0100N	0190W	026
6	AMC404906	RV - 2		· / · · · · · · · · · · · · · · · · · ·	0100N	0190W	026
1 State of Wyoming, County of Hot Springs 2.1 (Name) Kevin L. Mosser 3. Reside at (Address) 1028 Amoretti Street City Thermopolis County Hot Springs State WY Zip 82443 being duly sworn, depose and say that I am a citizen of the United States, more than eighteen years of age, that all of the facts set forth in this notice, subject to the provisions and penalties of 18 U.S.C. 1001 pertaining to the filing of false, fictitious, or fraudulent statements with the United States, are true and correct according to the best of my knowledge, information and belief. 4. Owner's name and address (If not shown in Items 1-3 above). 5. Dated: 12/22/2016 Signature: State: of Wyoming County of Hot Springs) Ss. The foregoing instrument was acknowledged before me by Kevin L. Mosser, this 22nd day of December, 2016. Witness my hand and official seal. No. of Claims: 6 x \$10 = \$60 Check No: 2354 Init. Accept No: 373/594 For BLM Use Only Kazen Slocum/ Notary Public My Commission Expires: September: 21, 2017							
My Commission Expires: September 21, 2017							

United States Department of the Interior Bureau of Land Management

Receipt

DIV OF LANDS, MINRLS & ENERGY ONE N CENTRAL AVE PHOENIX, AZ 85004 -4427

Phone: 602-417-9200

No:

3731594

Transaction #: 3836948

Date of Transaction: 12/29/2016

CUSTOMER:

KEVIN MOSSER

1028 AMORETTI ST

THERMOPOLIS, WY 82443-3016 US

LINE #	QTY	DESCRIPTION	REMARKS	UNIT PRICE	TOTAL
1	1.00) · · · · · · · · · · · · · · · · · · ·	NOI (6) 2016	- n/a -	60.00
			TOTA	AL:	\$60.00

PAYMENT INFORMATION					
1	AMOUNT:	60.00	POSTMARKED:	12/23/2016	
	TYPE:	CHECK	RECEIVED:	12/28/2016	
	CHECK NO:	: 2354			
	NAME:	: MOSSER, KEVIN 1028 AMORETTI ST THERMOPOLIS WY 82443-3016 US			

ll.	DEMADIC
	REMARKS
	
11	
[1	

This receipt was generated by the automated BLM Collections and Billing System and is a paper representation of a portion of the official electronic record contained therein.



PRESS FIRMLY TO SEAL

PRIORITY MAIL **POSTAGE REQUIRED**



US POSTAGE PAID \$6.45

Origin: 82443 Destination: 85004 0 Lb 1.80 Oz Dec 22, 16 5790060499-05

1006

PRIORITY MAIL ®2-Day

Expected Delivery Day: 12/27/2016

C041

USPS TRACKING NUMBER



9505 5118 0012 6357 0481 23

LABEL MAY BE REQUIRED.

FROM:

MOSSUR 1028 Amoretti St.

Thermopolis, WY 82443

TO: AHN: Mining Claring Property Country Chairman Stoke Office

ONE North Central Avenue Suik 800 Phoenix, AZ 85004

PS00001000014

EP14F July 2013 OD: 12.5 x 9.5

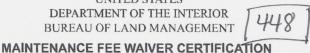
VISIT US AT USPS.COM® ORDER FREE SUPPLIES ONLINE





Form 3830-2 (October 2013)

UNITED STATES DEPARTMENT OF THE INTERIOR BUREAU OF LAND MANAGEMENT



FORM APPROVED OMB NO. 1004-0114

Expires: October 31, 2016

SEE INSTRUCTIONS ON PAGE 2

(Owner's Mailing Address)

- This small miner waiver is filed for the assessment year beginning on September 1, 2016 and ending on September 1, 2017
- The undersigned and all related parties owned ten or fewer mining claims, mill, or tunnel sites located and maintained on Federal lands in the United States of America on September 1, 2016
- The undersigned have performed the assessment work required by law for each mining claim listed prior to filing this waiver and understand that by filing this form, the undersigned must file an affidavit of assessment work with the Bureau of Land Management (BLM) by the December 30th following the filing of this waiver.
- The undersigned understand that if the assessment work obligation has not yet come due under 30 U.S.C. 28 (for those claims in their first assessment year only), a notice of intent to hold reciting this condition must be recorded by the December 30th following the filing of this waiver.
- The undersigned understand that mill and tunnel sites may also be listed on this waiver and be waived from payment of the maintenance fee, and that a notice of intent to hold for these sites is required to be filed with the BLM by the December 30th following the filing of this waiver.
- The undersigned understand and acknowledge that pursuant to 43 U.S.C. 1212 and 18 U.S.C. 1001, the filing or recording of a false, fictitious, or fraudulent document with the BLM may result in a fine of up to \$250,000, a prison term not to exceed five years, or both.
- The mining claims, mill or tunnel sites for which this waiver from payment of the maintenance fees is requested are:

CLAIM OR SITE NAME	BLM RECORDATION SERIAL NUMBER			
1. Nueva Alaska	AMC 386105			
2. New Desert	AMC 386106			
3. New Glory #1	AMC 386107			
4. New Glory #2	AMC 386108			
5. RV - #1	AMC 404905			
6. RV - #2	AMC 404906			
7.	R T TE			
8.	200 %			
9.	NA 2 0			
10.	Of			

The owner(s) (claimants) of the above mining claims and sites are: Kevin L. Mosser / Mosser Mining & Minerals, L.L.C. (Owner's Name - Please Print) (Owner's Signature) 1028 Amoretti Street Thermopolis WY 82443 (Owner's Mailing Address) (City) (State) (Zip Code) (Owner's Name - Please Print) (Owner's Signature) (Owner's Mailing Address) (City) (State) (Zip Code) (Owner's Name - Please Print) (Owner's Signature) (Owner's Mailing Address) (City) (State) (Zip Code) (Owner's Name - Please Print) (Owner's Signature)

(City)

tooness upomes

(Zip Code)

(State)

US POSTAGE PAID \$6.45

Destination: 85004 0 Lb 1.90 Oz Aug 24, 16 5790060499-05

1006

PRIORITY MAIL ®2-Day

Expected Delivery Day: 08/26/2016

C041

USPS TRACKING NUMBER



9505 5118 0012 6237 0151 08

· Mil

A CUSTOMS DECLARATION LABEL MAY BE REQUIRED.

FROM:

MOSSER 1028 Amoretti St. Thermopolis, WY

WY
82443
TO: Attn: Mining Paiks
Arizone State

BLM Arizone State Office

One North Central Avenue

Phoenix, AZ 85004-4427

PS00001000014

EP14F July 2013 OD: 12.5 x 9.5

VISIT US AT USPS.COM^o





U.S. Department of the Interior Bureau of Land Management Arizona State Office One North Central Avenue Phoenix, AZ 85004

RECEIVED
BLM AZ STATE OFFICE

2016 AUG 29 P 2: 43

PHOENIX, ARIZONA

Dear BLM Representative:

August 27th, 2016

Please Find enclosed a copy of my <u>Affidavit of Assessment Work</u> for the 2016 / 2017 fiscal year. I have completed the required Assessment Work for my 6-claims in Arizona.

Please append the enclosed document to the necessary files, and if possible send a "physical" receipt for the filing to the address below.

Thank You,

Kevin L. Mosser 1028 Amoretti Street Thermopolis, WY 82443

Please Note Change Of Address.

STATE OF ARIZONA

RECEIVED
BLM AZ STATE OFFICE

AFFIDAVIT OF ANNUAL ASSESSMENT ** CHARGE OF MINING CLAIM(S) AND SITE(S) PHOENIX. ARIZONA

TO ALL WHOM IT MAY CONCERN:

The undersigned, <u>Kevin L. Mosser</u>, certifies that at least **ONE HUNDRED DOLLARS {\$100.00}** of labor and expense was performed per claim as the required annual assessment work for the assessment year beginning / ending on <u>September 1st, 2016</u>, for the mining claims listed below.

Name(s) of Claim(s) or Site(s):	BLM Serial Number(s):
Nueva Alaska	AMC 386105
New Desert	AMC 386106
New Glory #1	AMC 386107
New Glory #2	AMC 386108
RV-#1	AMC 404905
RV-#2	AMC 404906
these claims in the future. Name and mailing address of the owner or claiman	Mosser Minning & Minerals 1028 Amoretti Street Thermopolis, WY 82443 (307) 864-4090
Dated this 26th day of August, 2016.	By: M. Mosse (Owner, Claimant, Agent)
0.1	
Subscribed, sworn to, and acknowledged before more than the second state of the second state of the second	ne, in L. Mosser. PATRICIA A. HUGHES COUNTY OF HOT STRINGS My Chambiasion Expired Ac-





THERMOPOLIS, WY

PRIORITY * MAIL *



DATE OF DELIVERY SPECIFIED*



USPS TRACKING™ INCLUDED*



INSURANCE INCLUDED*



PICKUP AVAILABLE

* Domestic only

WHEN USED INTERNATIONALLY, A CUSTOMS DECLARATION LABEL MAY BE REQUIRED.

FROM:

Mossea 1028 Amoretti St. Ther mapolis, WY 8244)

70: Bureau of Land Management Arizona Shake Office One North Carted Ave Phoenix, AZ 85004

Expected Delivery Day: 08/29/2016

USPS TRACKING NUMBER



9505 5118 0012 6240 0160 31

VISIT US AT USPS.COM® ORDER FREE SUPPLIES ONLINE



্ৰী স্কু This envelope is made from post-consumer waste. Piesse recycle = egain, স্কু ক্ল

U.S. Department of the Interior Bureau of Land Management Arizona State Office One North Central Avenue Phoenix, AZ 85004

Dear BLM Representative:

August 24th, 2015

Please Find enclosed a copy of my <u>Affidavit of Maintenance Fee Payment</u> for the 2015/2016 fiscal year. Payment is enclosed as check # 228 for \$930 (6-claims).

Please append the enclosed document to the necessary files, and if possible send the "physical" receipt for the transaction to the address below.

Thank You,

Nor Mosse

Kevin L. Mosser 820 Mondell Street Thermopolis, WY 82443

2015 AUG 28 P 1: 02



STATE OF ARIZONA

AFFIDAVIT OF MAINTENANCE FEE PAYMENT IN LIEU OF ANNUAL ASSESSMENT WORK FOR MINING CLAIM(S) AND SITE(S)

2015 AUG 28 P 4: 02
PHOENIX, ARIZONA

TO ALL WHOM IT MAY CONCERN:

The undersigned, <u>Kevin L. Mosser</u>, certifies that a payment of **ONE HUNDRED AND FIFTY-FIVE DOLLARS {\$155.00}** per claim was made to the Bureau of Land Management (BLM) in lieu of the assessment work for the assessment year beginning / ending on <u>September 1st, 2015</u>, for the mining claims listed below.

Name(s) of Claim(s) or Site(s):	BLM Serial Number(s):
Nueva Alaska	AMC 386105 7
New Desert	AMC 386106
New Glory #1	AMC 386107
New Glory #2	AMC 386108
RV- # 1	AMC 404905
RV-#2	AMC 404906
potential of these claims in the future. Name and mailing address of the owner or claimant:	Kevin L. Mosser Mosser Minning & Minerals 820 Mondell Street
	Thermopolis, WY 82443 (307) 864-4090
Dated this 24th day of August, 2015. By:	: Moss (Owner, Claimant, Agent)
Subscribed, sworn to, and acknowledged before me, This 24 th day of August, 2015 by Kevin L. I	Mosser. KAREN HITCHENS HOTARY PUBLIC STATE OF HOT SPRINGS WYOMING MY COMMISSION EXPIRES APRIL 15, 20 19
Karen Hitchens. (No	_ P
	"33P7/X

PRIORITY * MAIL *

DATE OF DELIVERY SPECIFIED*

USPS TRACKING™ INCLUDED*

INSURANCE INCLUDED*

PICKUP AVAILABLE

The strice only with the stric

WHEN USE HINTERNATIONALLY,
A SUSTOM'S DECLARATION
LABEL MAY BE REQUIRED.

FROM: Mosser 820 Mondell St. Thermopolis, WY 82443

U.S. Dept. of the Interior Bureau of Land Management Arizona State Office One North Central Avenue Phoenix, AZ 85004

Expected Delivery Day: 08/26/2015



VISIT US AT USPS.COM[®] ORDER FREE SUPPLIES ONLINE



United States Department of the Interior Bureau of Land Management

Receipt

LANDS/RECREATION & PLANNING ONE N CENTRAL AVE PHOENIX, AZ 85004 -2203 Phone: 602-417-9200

No:

3382080

Transaction #: 3480392

Date of Transaction: 08/31/2015

CUSTOMER:

MOSSER MINING & MINERALS LLC

820 MONDELL ST

THERMOPOLIS, WY 82443-2326 US

LINE #	QTY	DESCRIPTION	REMARKS	UNIT PRICE	TOTAL
1	1.00	LOCATABLE MINERALS / MINING CLAIMS- NOT NEW-UNADJUD,ONE AUTH NO. ONLY / MINING CLAIM MONEY RECEIVED CASES: AMC386105/\$930.00	MAINT FEE PYMNT - 6 2016	- n/a -	930.00
	TOTAL: \$930.00				

		PAYMENT INFORMATION	I	
1	AMOUNT:	930.00	POSTMARKED:	08/24/2015
	TYPE:	CHECK	RECEIVED:	08/28/2015
ļ.	CHECK NO:	228		
	13	MOSSER MINING & MINERALS 820 MONDELL ST THERMOPOLIS WY 82443-2326 U	IJ S	

REMARKS	

This receipt was generated by the automated BLM Collections and Billing System and is a paper representation of a portion of the official electronic record contained therein.



AMC 386105 404906

U.S. Department of the Interior Bureau of Land Management Arizona State Office One North Central Avenue Phoenix, AZ 85004

Dear BLM Representative:

August 20th, 2014

Please Find enclosed a copy of my <u>Affidavit of Maintenance Fee Payment</u> for the 2014/2015 fiscal year. Payment was made online.

Please append the enclosed document to the necessary files, and if possible send the "physical" receipt for the transaction to the address below.

Thank You,

Kevin L. Mosser 820 Mondell Street Thermopolis, WY 82443

BLM AZ STATE OFFICE 2011 AUG 25 P 2: 3 PHOENIX. ARIZONA

SENT COPY OF PECETPT 8/26/2014 fm.

STATE OF ARIZONA

AFFIDAVIT OF MAINTENANCE FEE PAYMENT IN LIEU OF ANNUAL ASSESSMENT WORK FOR MINING CLAIM(S) AND SITE(S)

TO ALL WHOM IT MAY CONCERN:

3107368

The undersigned, <u>Kevin L. Mosser</u>, certifies that a payment of **ONE HUNDRED AND FIFTY-FIVE DOLLARS {\$155.00}** per claim was made to the Bureau of Land Management (BLM) in lieu of the assessment work for the assessment year beginning / ending on <u>September 1st, 2014</u>, for the mining claims listed below.

Name(s) of Claim(s) or Site(s):	BLM Serial Number(s):
Nueva Alaska	AMC 386105
New Desert	AMC 386106
New Glory #1	AMC 386107
New Glory #2	AMC 386108
RV- # 1	AMC 404905
RV- # 2	AMC 4049 E AUG
The afore mentioned payment in lieu of assessment wor holding and maintaining said claims in good standing, a potential of these claims in the future. Name and mailing address of the owner or claimant:	Kevin L. Mosser Mosser Minning & Minerals 820 Mondell Street Thermopolis, WY 82443 (307) 864-4090
Dated this 20th day of August, 2014.	By: Non Mass
	(Owner, Claimant, Agent)
Subscribed, sworn to, and acknowledged before me, This John day of August, John by Kevin L. M Karin Hitchen (No	
	nary rubiic)

FROM:

Mossed 820 Mondell St. Therappolis, WY 8244)



TO:

US Dept of Interior
Burean of Land Managent
Arizona State Office
One North Central Are
Phaemax, AZ 85004

Utility Mailer 10 1/2" x 16" ReadyPost.

United States Department of the Interior Bureau of Land Management

Receipt

BUSINESS & SUPPORT SVCS DIV ONE N CENTRAL AVE SUITE 800 PHOENIX, AZ 85004 -4427

No:

3107368

Phone: (602) 417-9200

Transaction #: 3199018
Date of Transaction: 08/20/2014

CUSTOMER:

KEVIN MOSSER

820 MONDELL STREET THERMOPOLIS,WY 82443

LINE #	QTY	DESCRIPTION	REMARKS	UNIT PRICE	TOTAL
1	1.00	LOCATABLE MINERALS / MINING CLAIMS- NOT NEW-UNADJUD,ONE AUTH NO. ONLY / MINING CLAIM MONEY RECEIVED CASES: AMC404906/\$930.00		- n/a -	930.00
			TOTA	AL:	\$930.00

	PAYMENT INFORMATION						
NOTE: Items will appear on credit card statement as "BLM O Mining Claim".							
1	AMOUNT:	930.00	POSTMARKED:	N/A			
	TYPE:	CREDIT CARD	RECEIVED:	08/20/2014			
		KEVIN MOSSER 820 MONDELL STREET THERMOPOLIS WY 82443					
	CARD NO:	XXXXXXXXXXX0134	AUTH CODE:	188622			
	NAME ON CARD:	KEVIN MOSSER					
	EXPIRES:	12/2016					
	SIGNATURE:						

REMARKS	
TGM HITE	

This receipt was generated by the automated BLM Collections and Billing System and is a paper representation of a portion of the official electronic record contained therein.

386105

U.S. Department of the Interior Bureau of Land Management Arizona State Office One North Central Avenue Phoenix, AZ 85004

Dear BLM Representative:

August 15th, 2013

Please Find enclosed a copy of my <u>Affidavit of Maintenance Fee Payment</u> for the 2013/2014 fiscal year. Payment by company check is enclosed.

Please append the enclosed document to the necessary files, and if possible send the "physical" receipt for the transaction to the address below.

Thank You,

Kevin L. Mosser 820 Mondell Street Thermopolis, WY 82443

NO. OF CLAIMS

AMOUNT

RECEIPT NO.

NIT.

** BLM-ASO**

STATE OF ARIZONA

AFFIDAVIT OF MAINTENANCE FEE PAYMENT IN LIEU OF ANNUAL ASSESSMENT WORK FOR MINING CLAIM(S) AND SITE(S)

TO ALL WHOM IT MAY CONCERN:

Subscribed, sworn to, and acknowledged before me,

The undersigned, <u>Kevin L. Mosser</u>, certifies that a payment of ONE HUNDRED AND FOURTY DOLLARS {\$140.00} per claim was made to the Bureau of Land Management (BLM) in lieu of the assessment work for the assessment year beginning / ending on <u>September 1st, 2013</u>, for the mining claims listed below.

Name(s) of Claim(s) or Site(s):	BLM Serial Number(s):
Nueva Alaska	AMC 386105
New Desert	AMC 386106
New Glory #1	AMC 386107
New Glory #2	AMC 386108
RV-#1	AMC 404905
RV-#2	AMC 404906
The afore mentioned payment in lieu of assessment work would holding and maintaining said claims in good standing, and potential of these claims in the future.	
Name and mailing address of the owner or claimant:	Kevin L. Mosser Mosser Minning & Minerals 820 Mondell Street Thermopolis, WY 82443 (307) 864-4090
Dated this 15th day of August, 2013. By:	(Owner, Claimant, Agent)

, 2013 by Kevin L. Mosser.

(Notary Public)

PATRICIA A. HUGHES

COUNTY OF

HOT SPRINGS

United States Department of the Interior Bureau of Land Management

Receipt

LANDS/RECREATION & PLANNING ONE N CENTRAL AVE PHOENIX, AZ 85004 -2203 Phone: 602-417-9200

No:

2859938

Transaction #: 2945790

Date of Transaction: 08/20/2013

CUSTOMER:

KEVIN MOSSER 820 MONDELL ST

THERMOPOLIS, WY 82443-2326 US

LINE #	QTY	DESCRIPTION	REMARKS	UNIT PRICE	TOTAL
1	1.00	LOCATABLE MINERALS / MINING CLAIMS- NOT NEW-UNADJUD,ONE AUTH NO. ONLY / MINING CLAIM MONEY RECEIVED CASES: AMC386105/\$840.00	MAINT FEE PYMNT (6) 2014	- n/a -	840.00
			TOTA	AL:	\$840.00

	PAYMENT INFORMATION					
1	AMOUNT:	840.00	POSTMARKED:	08/15/2013		
	TYPE:	CHECK	RECEIVED:	08/19/2013		
	CHECK NO:	109				
NAME: MOSSER MINING MINERALS 820 MONDELL ST THERMOPOLIS WY 82443-2326 US						

REMARKS	

This receipt was generated by the automated BLM Collections and Billing System and is a paper representation of a portion of the official electronic record contained therein.

Amc 386105

U.S. Department of the Interior Bureau of Land Management Arizona State Office One North Central Avenue Phoenix, AZ 85004

Dear BLM Representative:

August 28th, 2012

Please Find enclosed a copy of my <u>Affidavit of Maintenance Fee Payment</u> for the 2012/2013 fiscal year. Payment by company check is enclosed.

Please append the enclosed document to the necessary files, and if possible send the "physical" receipt for the transaction to the address below.

Thank You,

Noi Man

Kevin L. Mosser 820 Mondell Street Thermopolis, WY 82443

NO. OF CLAIMS

AMOUNT RECEIPT NO.

INIT.

** BLM-ASO**

PHOENIX, ARIZONA





STATE OF ARIZONA

AFFIDAVIT OF MAINTENANCE FEE PAYMENT IN LIEU OF ANNUAL ASSESSMENT WORK FOR MINING CLAIM(S) AND SITE(S)

TO ALL WHOM IT MAY CONCERN:

Karen Slocum, Notary Public

The undersigned, <u>Kevin L. Mosser</u>, certifies that a payment of **ONE HUNDRED AND FOURTY DOLLARS {\$140.00}** per claim was made to the Bureau of Land Management (BLM) in lieu of the assessment work for the assessment year beginning / ending on <u>September 1st, 2012</u>, for the mining claims listed below.

Name(s) of Claim(s) or Site(s):	BLM Serial Number(s):
Nueva Alaska	AMC 386105
New Desert	AMC 386106
New Glory #1	AMC 386107
New Glory #2	AMC 386108
RV-#1	<u>AMC 404905 ≅</u>
RV- # 2	AMC 404906 5 4 2
The afore mentioned payment in lieu of assessment work holding and maintaining said claims in good standing, and potential of these claims in the future.	was made for the purposes of d to further develop the thineral
Name and mailing address of the owner or claimant:	Kevin L. Mosser Mosser Minning & Minerals 820 Mondell Street Thermopolis, WY 82443 (307) 864-4090
Dated this 28th day of August, 2012. By: _	(Owner, Claimant, Agent)
Subscribed, sworn to, and acknowledged before me, This 28th day of August 2012 by Kevin L. Mo	osser

(Notary Public)

Mosser 820 Mondell Sz. Thermopolis, WY 82443

RECEIVED

RIN AZ STATE OFFICE

WILL AUG 30 P 3 26

PHOENIX, ARIZONA

U.S. Dept. of the Firevior

Bureau of Land Management

Arizona State Office

One North Central Avenue

Phoenix, AZ 85004



Flat Rate Envelope

Apply Priority Mail Postage Here



1006

85004

U.S. POSTAGE PAID THERMOPOLIS.WY 82443 AUG 28.12 AMOUNT

\$5.90

United States Postal Service®

CONFRACTION

Days 250 0002 2532 8584

EP14H JAN 2011 Outer Dimension: 10 x 5





United States Department of the Interior Bureau of Land Management

LANDS/RECREATION & PLANNING ONE N CENTRAL AVE PHOENIX, AZ 85004 -2203

Receipt

No:

2646284

Phone: 602-417-9200 Transaction #: 2727054 Date of Transaction: 08/31/2012 CUSTOMER: KEVIN MOSSER 820 MONDELL ST THERMOPOLIS, WY 82443-2326 US

LINE #	QTY	DESCRIPTION	REMARKS	UNIT PRICE	TOTAL
1	1.00	1	MAINT FEE PYMNT (6) 2013	- n/a -	840.00
	TOTAL:				\$840.00

		PAYMENT INFORMATION		
1	AMOUNT:	840.00	POSTMARKED:	N/A
	TYPE:	CHECK	RECEIVED:	08/30/2012
	CHECK NO:	1801		
	11	MOSSER, KEVIN 820 MONDELL ST THERMOPOLIS WY 82443-2326 US		

REMARKS

This receipt was generated by the automated BLM Collections and Billing System and is a paper representation of a portion of the official electronic record contained therein.

Lead #'s (B) Ama 386 105 Ama 404905

MAINT	MAINTENANCE FEE PAYMENT								
Claimant Name: Kevin L. Mosser Address: 820 Mondul St., City: They morel's State: UYZip: 82443 Telephone: (307) 864 - 4090 E-mail address: Key mosser & col. com Signature: Mosser Check here if this is a change of address.				BLM Date Stamp	CHOENIX, ARIZONA	2011 AUG 22 P 1:1	LITAZ STATE OFF		
LINE	71110	CLAIM/CITE MANE	COUNTY	RECORDER	1	Ġ	9		
NO.	NOMBER	CLAIM/SITE NAME	DATA (If a	vailable)	TWP	RNG	SEC		
1		NUEVE ALASKA	MAR	LCOPA	5 N	10 w	33		
2	386106	NEW DESERT	LA	PAZ	5N	14W	21		
3		NEW GLORY #1	LA	PAZ	5 N	14 W	04		
4		NEW GLORY #2	LA	PAZ	5N	14W	05		
5	404905	RV - 1	LA	PAZ	10 N				
6	404906	RV - 2	,			19W	26		
7				PAZ	10 N	19W	26		
8				ENTERED IN	TOG	OMPL	1000		
9				SEP 0 1 20	111 m		× 8020 [] []		
10				— eth fin hi					

Form: MCF112

This form is available from the **Arizona Department of Mines and Mineral Resources** and may be reproduced.

No. of Claims: 6 x \$140 = Check No: 1 Init. 50

Receipt No.: 2411608

For BLM Use Only

List additional claims on Form MCF114.

Bureau of Land Management

Arizona State Office www.blm.gov/az/

Kevin L. Mossen

Attn: BLM

Mining Claim AMC 386105

is in your system

Nueve Alaskon

the Actual Claim Name is

Nueva Alaska E (arrect His margalli

August 22nd, 2011

Nevi Moss

United States Department of the Interior Bureau of Land Management

LANDS/RECREATION & PLANNING ONE N CENTRAL AVE PHOENIX, AZ 85004 -2203

OENIX, AZ 85004 -2203 Phone: 602-417-9200 No:

2411608

Receipt

Transaction #: 2486955

Date of Transaction: 08/22/2011

CUSTOMER:

KEVIN MOSSER

820 MONDELL ST

THERMOPOLIS, WY 82443-2326 US

SEP 0 1 2011

LINE #	QTY	DESCRIPTION	REMARKS	UNIT PRICE	TOTAL
1	1.00	LOCATABLE MINERALS / MINING CLAIMS-NOT NEW-UNADJUD,ONE AUTH NO. ONLY / MINING CLAIM MONEY RECEIVED CASES: AMC386105/\$840.00	MAINT (6) 2012	- n/a -	840.00
	TOTAL: \$840.00				

		PAYMENT INFORMATION	
NOTE: It	ems will appear on cre	dit card statement as "Bureau of Land Mg	mt CO".
1	AMOUNT:	840.00	POSTMARKED: N/A
	TYPE:	CREDIT CARD	RECEIVED: 08/22/2011
		MOSSER, KEVIN 820 MONDELL ST THERMOPOLIS WY 82443-2326 US	
	CARD NO:	XXXXXXXXXXXX4373	AUTH CODE: 02203Z
	NAME ON CARD:	KEVIN L MOSSER	
	EXPIRES:	04/2014	
	SIGNATURE:		

REMARKS	
TOWN THE S	

This receipt was generated by the automated BLM Collections and Billing System and is a paper representation of a portion of the official electronic record contained therein.

NOTICE!!

These documents have been scanned!

Do not place un-scanned documents beneath this notice!

Do not remove this notice from this file!

GPO Jacket No. 560-102 Print Order 61540 Rise Business Services, LLC Job=AZ15 5/17/2019



Box Number= AZ15062



Claim Begin-End: AMC404905-AMC404906

6 Location Notices-Amendments and Supporting Documents

AMC 404905

MINING CLAIM STATUS REPORT

DATA SEED 1.0.004	MTP Checked by <u>FEB 16 7011 PB</u>
ENTERED FEB 16 2011 08	GEO Checked by FEB 16 2011 PB
LEAD SERIAL NUMBER AMC 404 909	thru AMC 404906
# OF CLAIMS & TYPE	CHARGES
	Location Fee @ \$34 = \$ 6 8 6 0 0
# PLACER Pr	ocessing Fee @ \$15 = \$ 3000
# ASSOCIATION PLACER Mainte	enance Fee @ \$140 = _\$ \$ \$ \$ \$
# MILL SITE	Overage (+) \$
#TUNNEL SITE	Shortage(-) \$
	Other Fees \$
	TOTAL \$
ARE THERE ENOUGH LOCATORS? Yes () No ()	
DOCUMENTS RECEIVED VIA -	TIMELY FILED?
Over-the-Counter () Mail ()	Yes (V) No ()
	SEC W
	SEC
	SEC
	SEC
BLM () FOREST SERVICE ()	SUBJ TO PL 359: Yes () No ()
WILDERNESS AREA: No () Yes ()	
SPLIT ESTATE - N/A() SX() PX() SRHA() Proper Notice Filed if Located on SHRA Lands?	
RECONVEYED MINERALS ON BLM LANDS REQUIRE OPENII	NG ORDERS FROM 1944 TO 1993 -
Open to Entry on: N/A	
COMMENTS/STATUS - VOID () PARTIALLY VOID () PVT MINERALS () WITHDRAWN LANDS ()
OTHER ()	
Claimant acknowledges that portions of the following c	laims(s) site(s) may be void or voidable.
Printed Name of Claimant	Signature of Claimant

DATE 5/4/2011	INITIALS KE

Dear Mining Claimant:

Our office has inadvertently stamped your documents with the year 2010 when in it should be, 2011.

We have corrected the copies here in your case file and are now sending you a copy of the documents back with the corrected date.

Please accept our apologies for this oversight. If you have any questions you may call this office: 602.417.9200

Thank you,

Arizona State Office BLM Public Room

AMC 4905-404906

U.S. Department of the Interior Bureau of Land Management Arizona State Office One North Central Avenue Phoenix, AZ 85004

Dear BLM Representative:

January 8th, 2011

Please find enclosed copies of my <u>Lode Location Notices</u> for the RV-1 and RV-2 claims located in La Paz County Arizona.

I have also enclosed a payment of \$189 per claim (\$378 total) to cover the initial filing costs associated with these claims.

Please "file" the enclosed documents on my behalf, and if possible send the "physical" receipt for the transaction to the address below.

Thank You,

ou, Masin Kevin L. Mosser 820 Mondell Street Thermopolis, WY 82443

PLEASE PRESS FIRMLY





PLEASE PRESS FIR



Flat Rate Mailing Envelope

For Domestic and International Use

Visit us at usps.com



Any amount of mailable material may be enclosed, as long as the envelope is not modified, and the contents are entirely confined within the envelope with the adhesive provided as the means of closure.

INTERNATIONAL RESTRICTIONS APPLY:

4-POUND WEIGHT LIMIT ON **INTERNATIONAL APPLIES**

Customs forms are required. Consult the International Mail Manual (IMM) at pe.usps.gov or ask a retail associate for details.

From:/Expéditeur:

820 Mardell St. Thernoydis, WY 82443

To:/Destinataire:

Attn: Mining Claims U.S. Rept of Interior Bureau of land Management Arizona State Office ONE North Control Avenue Phoenix, AZ 85 004

U.S.A.

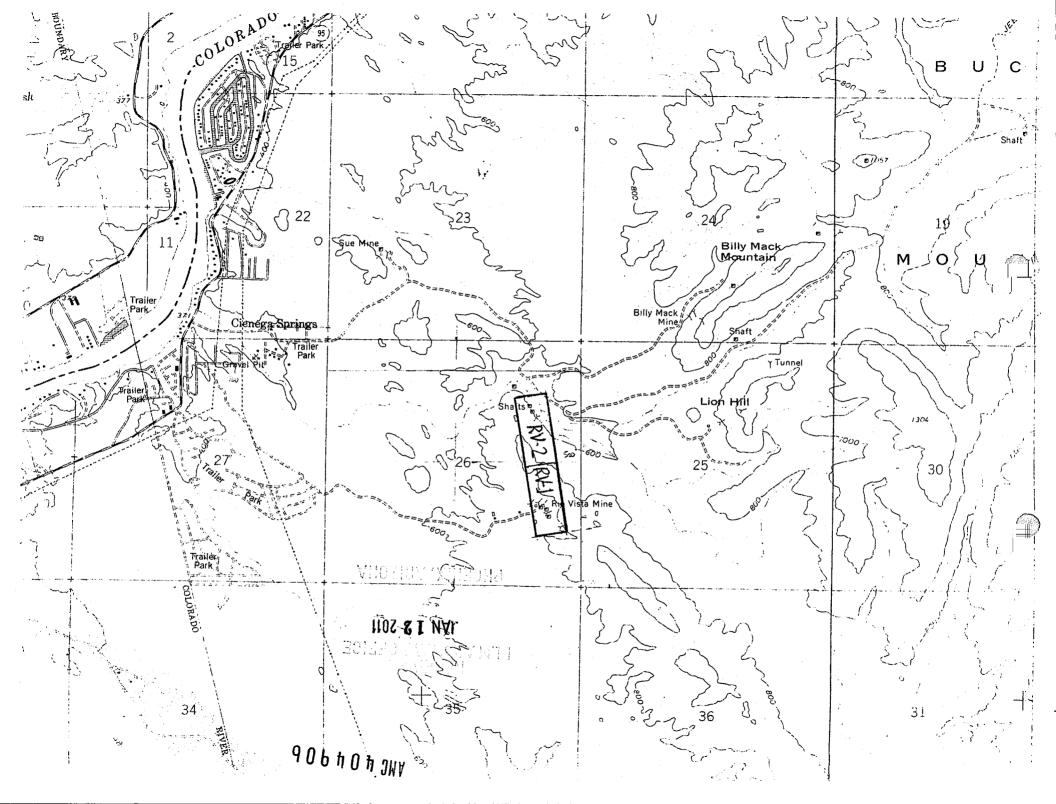
082708_PM_EP14F

USPS packaging products have been awarded Cradle to Cradle Certification^{sм} for their ecologically-intellig

Please recycle.



LOCATION NOTICE FOR LODE MINING CLAIM	
NOTICE IS HEREBY GIVEN that the	BLM
lode mining claim has been located	Date Stamp
by Kevin L. Mossee whose current mailing	
address is 820 Mondul St.	20(
Thermopolis, WY 82443.	
The general course of this claim is Nicow	and it is situated in La \a2
County, Arizona. This claim is 1,500' feet in length and 6	
from the location monument on which this location notice is posted app	proximately 200 feet in a
SIC°E direction to the Southern end line and 1,300' feet in a	a <u>N 10° W</u> direction to the
บ่องเหมือง end line. This claim is marked by six monuments, one at	each corner and one at the center of each
end line of the claim.	
The location monument on which this notice is posted is situated within	Section 26 , Township 10
<u> </u>	zona and this claim encompasses portions
of the following quarter section (s), section (s), Township (s) and Range	∍ (s)
SE 1/4, Section 26, 71	ION RIGIU
Gila Salt River Base and Meridian, Arizona.	,
The locality of this claim with reference to some natural object or perma	nent monument and additional information
(if any) concerning its locality are as follows: 7000'	N'40 E to Billy Mack
Man Nitain	
DATED AND POSTED on the ground this 28+4 day of Octob	20 <u>/0</u> .
DATED AND POSTED on the ground this day of day of	
OCATOR (s)	
OCATOR (s) Run Moss	PATRICIA A UNIQUE
$\dot{\mathcal{M}}$. $\overline{\mathcal{M}}_{1}$	PATRICIA A. HIGHEN OF OTHER PROPERTY OF THE PATRICIA A. HIGHEN TO THE PATRICIA A. HIGHEN THE PATRICIA OF THE P



===
3
=
0
=
_
5

LOCATION NOTICE FOR LODE MINING CLAIM		5		
NOTICE IS HEREBY GIVEN that the	BLM S	.		
lode mining claim has been located	Date Stamp			
by Kevin L. MOSSER whose current mailing	2 201	<u> </u>		
address is 820 Mondell St.	_		50	
Thumopolis, WY 82443.			[7]	
The general course of this claim is	and it is situ	nated in <u>La</u>	Paz	
County, Arizona. This claim is 1,500 feet in length and 60)o'	feet in width. Th	is claim runs	
from the location monument on which this location notice is posted app	oroximately	100 ¹ feet	in a	
N 10°W direction to the Northun end line and 1400, feet in	a <u>SIC° E</u>	direction to t	he	
Southwa end line. This claim is marked by six monuments, one at				
end line of the claim.				
The location monument on which this notice is posted is situated within	Section	26, Towns	hip <u>10</u>	
North, Range 10 近线上, Gila Salt River Base and Meridian, Ari				
of the following quarter section (s), section (s), Township (s) and Rang	e (s) <u>S</u>	NE 1/4	and	
NE /4, Section 26, TION				
Gila Salt River Base and Meridian, Arizona.		, ,		
The locality of this claim with reference to some natural object or perm	anent monu	ment and additi	onal information	
(if any) concerning its locality are as follows: 6000 NE				
:			7	
Mountain	······································			
224 0		10		
DATED AND POSTED on the ground this 23th day of Octo	ter,	20 PATRICIA A. HUG	CHES NOTARY PL	JBLIC S
LOCATOR (s) News Moss		COUNTY OF HOT SPRINGS	STATE WYOMI	OF 🖇
Potricia a Hugher My Commission Expires: June,	10 Acul	My Comm	asign Environding 20	4
notary hiblic my commission office. There	7,014	Re	vised July 2005	7

This form is available from the Arizona Department of Mines & Mineral Resources and may be reproduced.

RUN DATE:

02/16/2011 Page 1 of 1

BUREAU OF LAND MANAGEMENT

Input Parameters for Geographic Report with Land

System Id = CR

Admin State = AZ

Geo State = AZ

Casetype Begins With

Case Disp Txt = AUTHORIZED, CANCELLED, EXPIRED, PENDING, REJECTED, RELINQUISHED, WITHDRAWN

Mer Twp Rng =

Section =

Mtrs = 14 0100N 0190W 026, 14 0100N 0190W 999

Commodity =

Commodity Txt =

Pending Org =

Pend Org Decode =

Total Rows Returned:

RUN TIME: 03:23 PM

Adm State: AZ

UNITED STATES DEPARTMENT OF INTERIOR **BUREAU OF LAND MANAGEMENT GEOGRAPHIC REPORT WITH LAND** Sorted by Meridian Township Range

RUN DATE:

02/16/2011

Page 1 of 2

Act Pend

Act Pend

Serial Number: AZA 006044 **Total Case Acres:** 20.000

Sur Typ Sur Num Suff **Subdivision** Sect **Act Pend** 0100N 0190W Casetype 14 Case Disp FF 026 1 NENE, N&E OF OSBORNE RD;

240006 **AUTHORIZED**

Serial Number: AZA 011568 **Total Case Acres:** 0.730

Sur Typ Sur Num Suff Subdivision Sect Casetype 14 0100N 0190W Case Disp

286203 **AUTHORIZED** 026 **MNR** 1 S2N2NE:

Serial Number: AZA 018117 5.510 **Total Case Acres:**

Sur Typ Sur Num Suff Subdivision Sect Casetype Case Disp 14 0100N 0190W **Act Pend**

281007 **AUTHORIZED** 026 FF POR OF NE

Serial Number: AZA 029071 1.040 **Total Case Acres:**

Sur Typ Sur Num Suff **Subdivision** Casetype Sect **Act Pend** 0100N 0190W **Case Disp** 14

281001 **AUTHORIZED** 026 **ALIQ** NWSW:

Serial Number: AZA 03357001 **Total Case Acres:** 20.000

Sur Typ Sur Num Suff **Subdivision** Sect Casetype 14 0100N 0190W Case Disp

274000 **AUTHORIZED** 026 MNR E2SESW; RUN TIME: 03:23 PM

Adm State: AZ

UNITED STATES DEPARTMENT OF INTERIOR **BUREAU OF LAND MANAGEMENT GEOGRAPHIC REPORT WITH LAND** Sorted by Meridian Township Range

RUN DATE:

02/16/2011

Page 2 of 2

Serial Number:

AZA 033571

Total Case Acres:

2.647

Casetype Case Disp

14 0100N

Sect 0190W

Sur Typ Sur Num Suff

Subdivision

Act Pend

281001

AUTHORIZED

026

ALIQ MNR

NWSW;

SWNESW, W2SESW;

Serial Number:

AZA 033752

Total Case Acres:

2.047

Casetype

Case Disp

14

0100N

0190W Sect Sur Typ Sur Num Suff

Subdivision

Act Pend

289001

AUTHORIZED

026

FF MNR

S2S2S2SWSESW; S2S2S2SWSW;

TOWNSHIP 10 NORTH RANGE 19 WEST OF THE GILA AND SALT RIVER MERIDIAN, ARIZONA

STATUS OF PUBLIC DOMAIN

LA PAZ COUNTY

LAND AND MINERAL TITLES SEE SUPPLEMENTAL PLAT INDEX TO SEGREGATED TRACTS RESURVEY ORIGINAL SURVEY
TRACT NO T R SEC SUBDIVIS SUBDIVISION 11 FOR ORDERS AFFECTING DISPOSAL OR USE OF UNIDENTIFIED LANDS WITHDRAWN FOR CLASSIFICATION, MINERALS, WATER AND/OR OTHER PUBLIC PURPOSES, REFER TO INDEX OF MISCELLANEOUS DOCUMENTS. DIST NO 5 MDS 463 NE SEE SUPPLEMENTAL PLAT NO 2 SEE SUPPLEMENTAL PLAT 464 SE A 7776 R/W 5' Sec 12 : Lot 6, W1/25W1/45W1/4 15 13 AZA 25057 R/W 7.5' Sec 12 ; Lot 5, SW1/4NE1/4 50 3/14/1929 Wdl Colorado River Storage Proj Sec 14 : Lots 9, 10, 14 SEE SUPPLEMENTAL PLAT SEE SUPPLEMENTAL PLAT NO 2 IL 570 0/C 22 23 24 - 50°. PHX 0803 R/₩ 29 4 26.75 945412 Fi 37.89 ₹_{2 26.60} T 3 14.461 7 38.98 EO 11/22/1873 Wolf Colorado River Ind Re 34'09'36"N Lot 114"11'22"W CURRENT TO SCALE in chains T ___10_N 6-4-2007

PLEASE PRESS FIRMLY



1006











For Domestic and International Use

Visit us at usps.com



Any amount of mailable material may be enclosed, as long as the envelope is not modified, and the contents are entirely confined within the envelope with the adhesive provided as the means of closure.

INTERNATIONAL RESTRICTIONS APPLY:

4-POUND WEIGHT LIMIT ON **INTERNATIONAL APPLIES**

Customs forms are required. Consult the International Mail Manual (IMM) at pe.usps.gov or ask a retail associate for details.

From:/Expéditeur:

Mossen 822 Mardell S+. Thernopolis, WY 82443

To:/Destinataire:

Attn: Mining Claims U.S. Pept of Inserior Bureau of land Management Arizona State Office ONE North Control Avenue Phoenix, AZ

Country of Destination:/Pays de destination:

U.S.A.



USPS packaging products have been awarded Cradle to Cradle CertificationSM for their ecologically-intelligent design. For more information go to mbdc.com/usps Cradle to Cradle Certified^{CM} is a certification mark of MBDC.





